## •PROJECT GROUNDBREAKING•

## +HYDRO+

ABTAHEE SAFEEN & OSHMITA SHASHI

## TABLE OF CONTENTS

01

## Challenge

What is the challenge the proposed solution is addressing, and why is solving it important?



## Viability

How will the solution improve the state of the art?

03

#### Innovation

How viable is the proposed solution?



#### Summary

Why our innovation is better than everyone else's?

# + THE CHALLENGE

We are proposing a Hydropower Structure in order to use water as a renewable source of energy instead of electricity. We will assess the waters near the dam to make sure we don't cause any harm to the water and the sea life within it .

## WHAT TO EXAMINE:

#### SOIL

We need to examine the soil and mineral content so see if it holds the dam effectively.

#### RAINFALL

We need to examine the rainfall to in the rivers nearbys to see how much power it is providing to the facility

#### SEISMIC ACTIVITY

We also need to observe the site for any potential hazards magnitudes and earthquakes or flooding



# 2

#1

+

#3

## **CAUSES OF FAILURE:**

#### #1

+

Where the site is located and the geographic location of the site. Some locations are not as good as others. The Hydropower Dam can then cause damage to the surrounding environment.

#### #2

Seismic activity can cause the Hydropower Dam to collapse or fail. It can also increase the river activity giving too much water power or too little water power.

## NSD AND QUALITY

 $\mathbf{O}$ 

0

- This will have geo-referenced data and tests to ensure it is a NSD.
- This i will have ensured quality control through the whole phase of testing, assessing and building the dam.
- This approach presents a solution pathway for increasing hydropower
- Guideline for those in the future that want to build more hydropower facilities.



## **RISKS OF THE DAM:**

RISK #1

+



Dams can have is it can cause environmental damage to the homes, and natural habitats in the area RISK #2



Hydropower is heavily dependent on precipitation and water. RISK #3



The quality of the water can change so it can impact fish or sea animal life in the waters that are around the dam.

## **INFORMATION**



### Length

First it will take 4 to 7 years to construct a full operation hydropower dam.



#### Costs

Safety protocols, construction and analysis will be between \$4,000-\$8,000 on mountainous terrain

## Quality

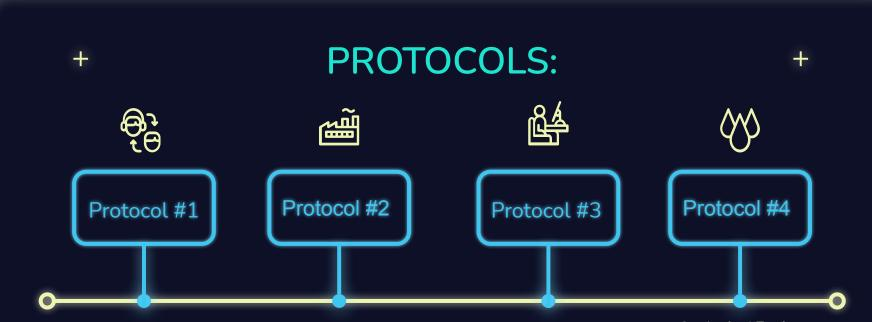


Quality assurance are higher in mountainous terrain due to the foundational system cost is very low.

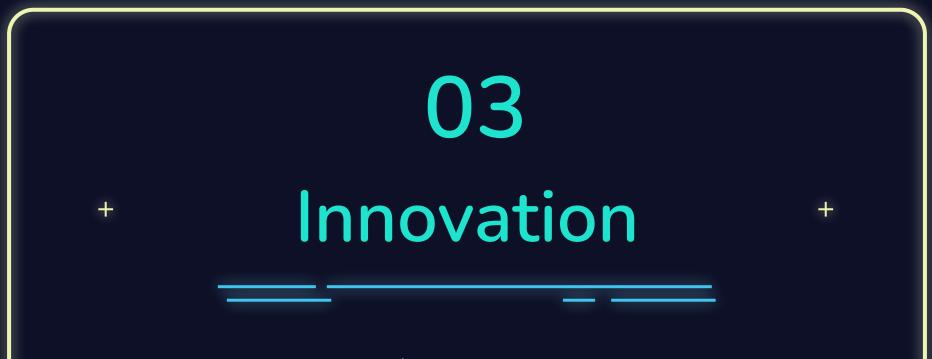


#### Treatment

Subsurface treatment is a little more costly in valley terrain due to additional seepage in the soil.



Warning signs around the area of the dam to ensure that people know what is going on around the dam. Boat restraining barriers all around the dam to prevent any potential hazards from interrupting or even damaging the area of construction. Meteorologist to watch for any climate changes for rainfall, and flooding, Geological Engineers will watch for water seepage in the terrain.



How viable is the proposed solution?

## **TIME PERIOD & COST**



#### TIME

The solution will be built over the next 5 years with the previous assessments on the geological location, the landscape, and site assessment. It can be built the fastest on mountainous terrain



#### COST


The range for small hydropower projects is between \$1,300/kW and \$8,000/kW. U.S., hydropower is produced for an average of 0.85 cents per kilowatt-hour (kwh). Cheapest on mountainous terrain

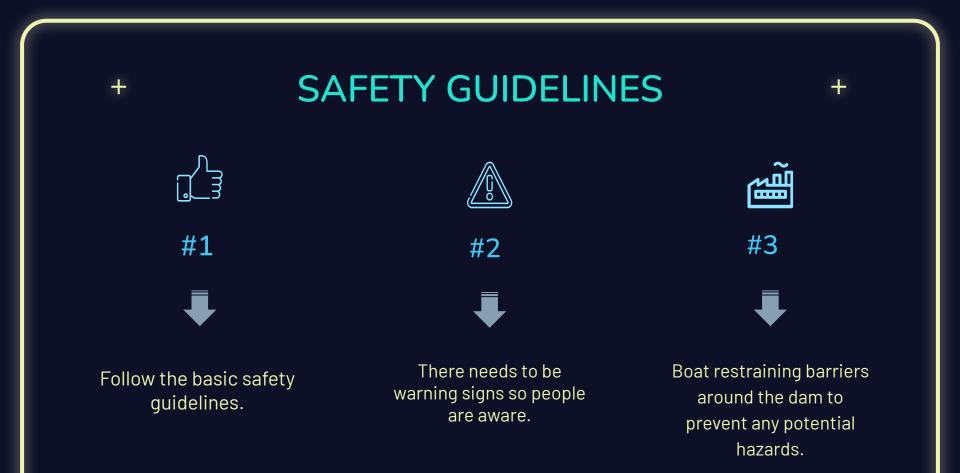
## **PRODUCTION COST GRAPH**

╋

+

## U.S., hydropower is produced for an average of 0.85 cents per kilowatt-hour (kwh).





## MATERIALS NEEDED

 $\mathbf{O}$ 

• Generator, a turbine, a reservoir,

0

- Safety regulation workers, construction workers
- Meteorologist, Geological Engineers
- Concrete, masonry, steel, timber, plastic and rubber



others proposed?

